Binns Bridge Part 8 – Royal Canal Greenway Phase 3

Part 8 Application Briefing to Central Area Committee – 9th May 2023

Conor Lynch, Senior Executive Engineer, BA BAI MSc MA MIEI









Binns Bridge (Part 8) – Royal Canal Greenway Phase 3: Presentation Outline

- 1) Scheme Overview
- 2) Planning History
- 3) Existing Conditions
- 4) Design Constraints
- 5) Proposals
- 6) Visualisations

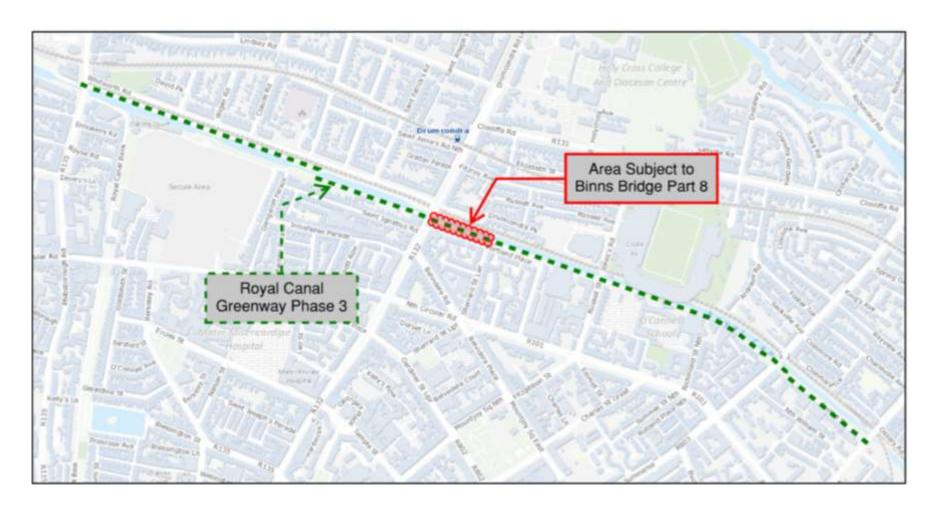






Binns Bridge – Royal Canal Greenway Phase 3: Scheme Overview

Location:









Binns Bridge (Part 8) – Royal Canal Greenway Phase 3: Planning History

2015 Part 8 Approval – Planning Ref. 2870/15

- Approval obtained for Phases 2, 3 & 4 simultaneously
- Royal Canal Phase 3 Scheme currently on site.

Main Scheme Objective:

To reduce the steep gradient on the tow path approaching Dorset Street from 10% to 5% as stipulated in the National Cycle Manual







Binns Bridge (Part 8) – Royal Canal Greenway Phase 3: Existing Conditions



Existing site layout showing steep Tow Path Gradient to Dorset St. 2nd Lock & Binns Bridge.

Existing Site Layout showing tow path, adjacent apartments & jetty.









Binns Bridge (Part 8) – Royal Canal Greenway Phase 3: Existing Conditions



Existing Site Layout showing 2nd Lock Access Controls

Existing Site Layout Showing Binns Bridge and 2nd Lock









Binns Bridge (Part 8) – Royal Canal Greenway Phase 3 : Site Constraints



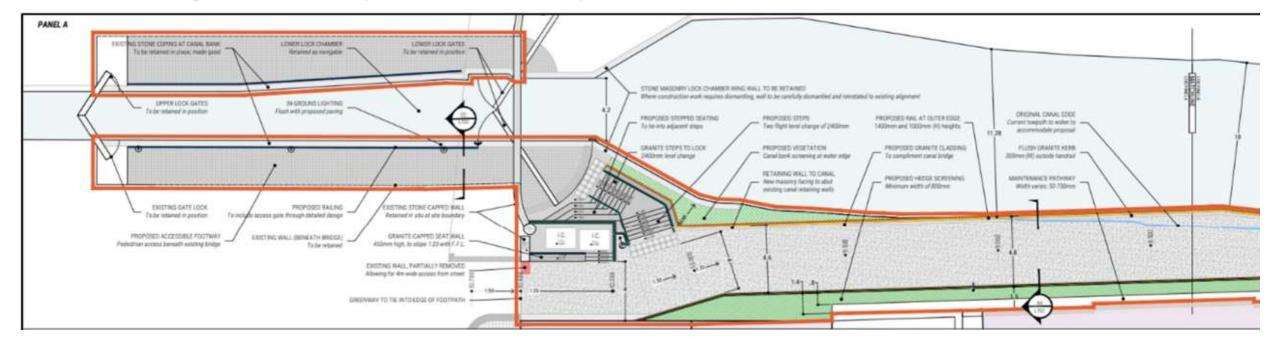
- Proximity of Binns Bridge which is a Protected Structure
- Immediately adjacent Royal Canal, a pNHA
- Proximity of the 2nd Lock
- Underground Gas Installation
- Existing apartment blocks bordering the tow path
- A jetty alongside the towpath







Binns Bridge (Part 8) – Royal Canal Greenway Phase 3 : Proposals



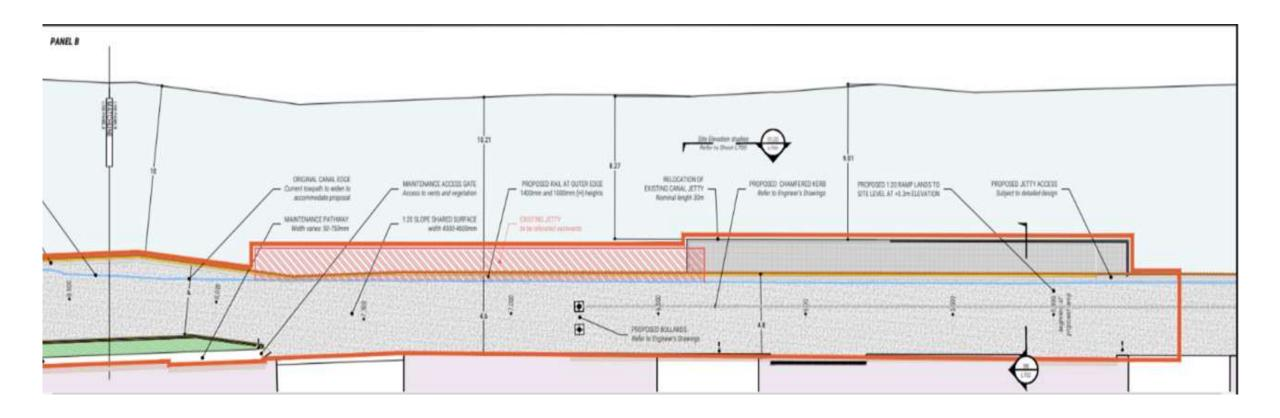
- Provide a longer shared ramp connecting the Greenway to Dorset Street.
- Improve gradients to the maximum permitted 5%. (National Cycle Manual)
- Narrowing the canal channel but maintaining the required 10m for Navigation.
- Improvements to the Public Realm at Binns Bridge.
- Provision of soft landscaping, which will provide improved screening for local properties.







Binns Bridge (Part 8) – Royal Canal Greenway Phase 3: Proposals









Binns Bridge (Part 8) - Royal Canal Greenway Phase 3 : Proposed Elevation



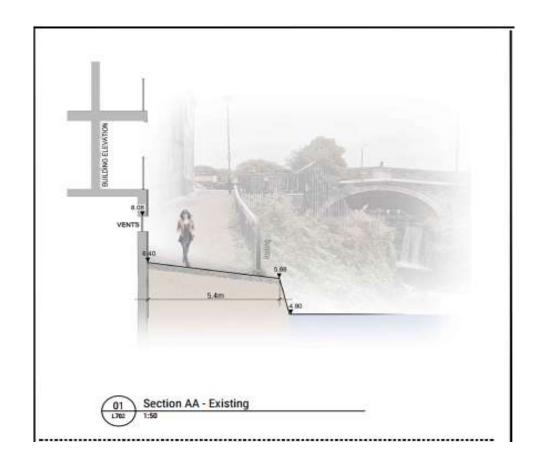


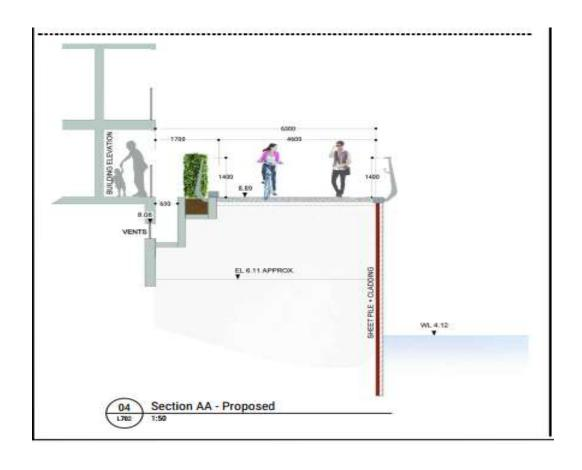
DUBLIN CITY COUNCIL

BINIS BREIGE, ROYAL CANAL

SITE ELEVATIONS - EXISTING AND PROPOSED

Binns Bridge (Part 8) - Royal Canal Greenway Phase 3 : Proposed Cross Sections











Binns Bridge (Part 8) – Royal Canal Greenway Phase 3: Visualisations

Proposed View from Greenway on Approach to Binns Bridge & 2nd Lock





Proposed View from Binns Bridge along the Greenway







Thank You for Listening!

Questions

Conor.Lynch@dublincity.ie





